Nugget City, YT, to Whitehorse, YT


ROADWAY & CONDITIONS – 252.6 miles

YT Route 1 – Alaska Highway

- Good roadway surface and varying shoulder width moderate to very narrow
- Highway speeds BUT WATCH FOR ANIMALS on roadway
- Very few small towns along the route
 - Frost heaves infrequent, but became more frequent approaching Whitehorse
- CAMPGROUND
 - Pioneer RV Park
 - Stay: 3 Nights
 - Cost: \$93.56 CAD (~\$86.08 USD)
 - Site: Pull through, level
 - Full Hook Up (FHU): 30A, water, sewer (water fair)
 - Free WiFi, but data transfer limited to
 ~2 GB/day, all devices

Nugget City, YT, to Whitehorse, YT

PHOTO ADVENTURE



Nugget City, YT, to Whitehorse, YT



Nugget City, YT, to Whitehorse, YT



Nugget City, YT, to Whitehorse, YT



Nugget City, YT, to Whitehorse, YT



Raymond & Janet Church (G8r.Ray) & (jags1fan)

Nugget City, YT, to Whitehorse, YT



Whitehorse, YT, to Tok, Alaska

- ROADWAY & CONDITIONS 396.0 miles
 - YT Route 1 Alaska Highway Whitehorse to Alaskan Border
 - Some sections (few and short) have good surface and shoulders
 - Mostly highway speeds along those sections
 - Most sections (especially the last 100 miles) have poor surface with frequent frost heaves (6" to 18" deep)
 - Highway speeds MAYBE, BUT expect 15-20 mph for the last 100 miles
 - Small towns along the route
 - Border Crossing
 - Agents are very courteous and provided route conditions status
 - Delay: ~10 minutes
 - AK Route 2 Alaska Highway Alaska Border to Tok, AK
 - Good roadway surface and shoulders a few frost heaves, but not deep
 - Highway speeds BUT WATCH FOR ANIMALS on roadway
 - No towns along the route



Whitehorse, YT, to Tok, AK

CAMPGROUND

Sourdough Campground

Stay: 3 Nights


Cost: \$126.90 USD

Site: Pull through


Full Hook Up (FHU): 30A, water, sewer (water not poor, but requires filters)

Whitehorse, YT, to Tok, AK

PHOTO ADVENTURE



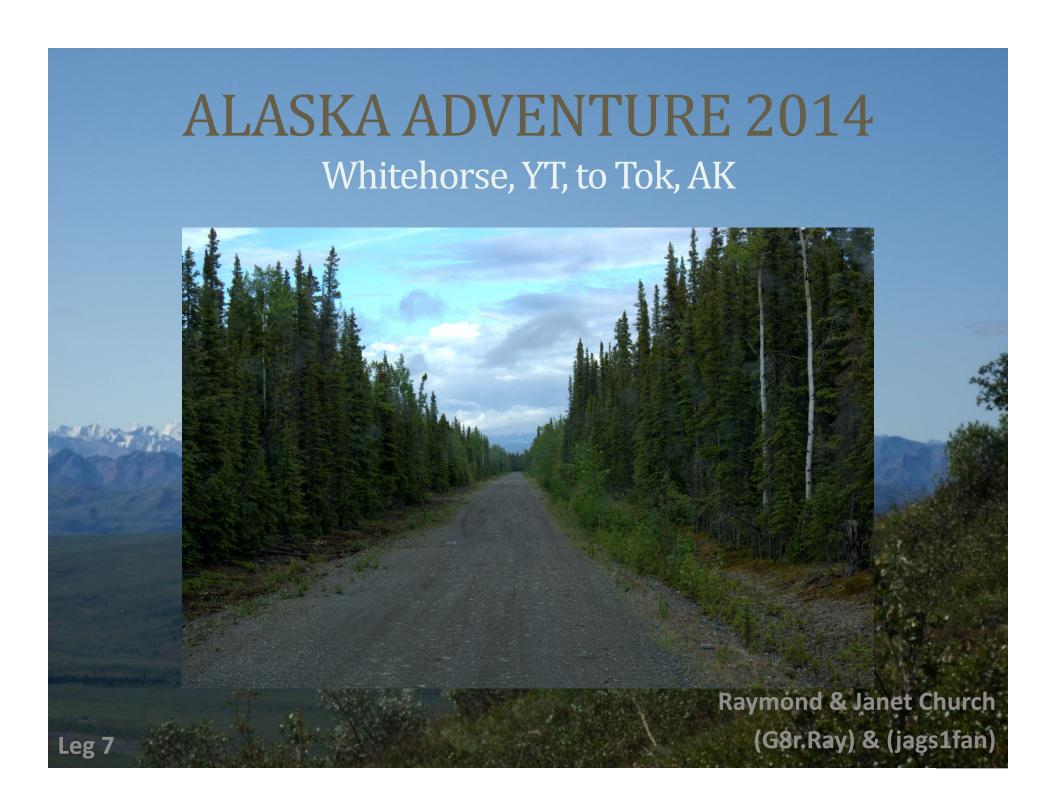
Whitehorse, YT, to Tok, AK





Whitehorse, YT, to Tok, AK





Tok, AK, to Anchorage, AK

ROADWAY & CONDITIONS – 314.5 miles

AK Route 1 – Glenn Highway

- Good roadway surface but narrow shoulders
- Highway speeds BUT WATCH FOR ANIMALS on roadway
- Within 75 miles of Anchorage, traffic increases, the roadway narrows with very narrow shoulders, hairpin turns into uphill 7%-8% grades, and rocks extend to the roadway shoulders
- Many scenic turnouts
- Very few small towns along the route

Tok, AK, to Anchorage, AK

CAMPGROUND

Golden Nugget RV Park

Stay: 13 Nights

Cost: \$844.80 USD

Site: Pull through, Not level


Full Hook Up (FHU): 50A/30A, water, sewer (water not poor, but requires

filters)

Tok, AK, to Anchorage, AK

PHOTO ADVENTURE












Tok, AK, to Anchorage, AK






Tok, AK, to Anchorage, AK



Raymond & Janet Church (G8r.Ray) & (jags1fan)

Tok, AK, to Anchorage, AK



Tok, AK, to Anchorage, AK





Tok, AK, to Anchorage, AK



Tok, AK, to Anchorage, AK



Tok, AK, to Anchorage, AK



Raymond & Janet Church (G8r.Ray) & (jags1fan)

Tok, AK, to Anchorage, AK

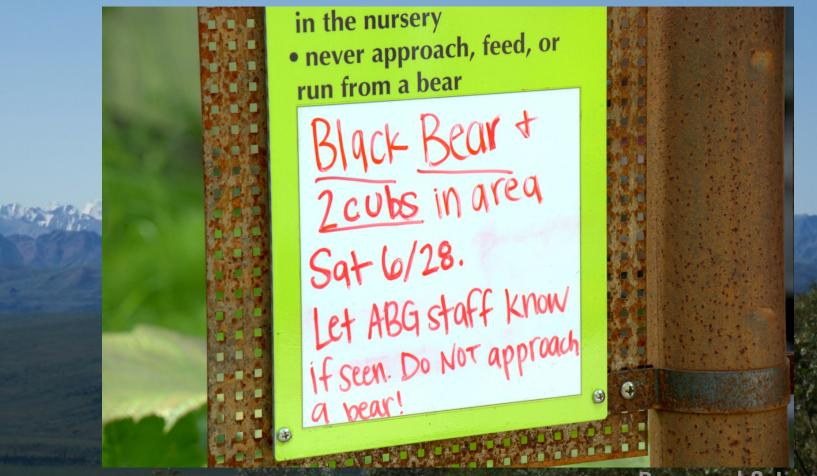


Raymond & Janet Church (G8r.Ray) & (jags1fan)

Tok, AK, to Anchorage, AK



Tok, AK, to Anchorage, AK



Tok, AK, to Anchorage, AK



Raymond & Janet Church (G8r.Ray) & (jags1fan)



Tok, AK, to Anchorage, AK



Anchorage, AK, to Seward, AK

ROADWAY & CONDITIONS – 122.1 miles

AK Route 1 – Glenn Highway & AK Route 9

- Good roadway surface
- Highway speeds
- A few scenic turnouts
- Very few small towns along the route

CAMPGROUND


- Stoney Creek Campground
 - Stay: 5 Nights
 - Cost: \$211.15 USD
 - Site: Pull through, Not level
 - Full Hook Up (FHU): 50A/30A, water, sewer (water not poor, but requires filters)

 Raymond & Janet Church

(G8r.Ray) & (jags1fan)

Anchorage, AK, to Seward, AK

PHOTO ADVENTURE



Anchorage, AK, to Seward, AK



Raymond & Janet Church (G8r.Ray) & (jags1fan)

Anchorage, AK, to Seward, AK



Raymond & Janet Church (G8r.Ray) & (jags1fan)

Anchorage, AK, to Seward, AK



Raymond & Janet Church (G8r.Ray) & (jags1fan)

Anchorage, AK, to Seward, AK



Anchorage, AK, to Seward, AK



Anchorage, AK, to Seward, AK



Raymond & Janet Church (G8r.Ray) & (jags1fan)

Anchorage, AK, to Seward, AK



Anchorage, AK, to Seward, AK



Anchorage, AK, to Seward, AK



Seward, AK, to Anchorage, AK

ROADWAY & CONDITIONS – 123.6 miles

AK Route 9 & AK Route 1 – Glenn Highway

- Good roadway surface
- Highway speeds
- A few scenic turnouts
- Very few small towns along the route

CAMPGROUND

- Golden Nugget Campground
 - Stay: 2 Nights
 - Cost: \$86.40 USD
 - Everything else is the same as previous stay in Anchorage

Seward, AK, to Anchorage, AK

PHOTO ADVENTURE



Seward, AK, to Anchorage, AK



Seward, AK, to Anchorage, AK



Anchorage, AK, to Fairbanks, AK

ROADWAY & CONDITIONS – 364.2 miles

AK Route 3 – George Parks Highway

- Mostly good roadway surface and shoulders; however, near Denali, there are several construction zones with pilot cars and wait times of 30 minutes or longer
- Highway speeds, except for roadway near Denali
- A few scenic turnouts
- A few small towns along the route

CAMPGROUND

- Riverview Park Campground
 - Stay: 22 Nights
 - Cost: \$870.00 USD
 - Site: Pull through, Not level
 - Full Hook Up (FHU): 50A/30A, water, sewer (water not poor, but requires filters)

Anchorage, AK, to Fairbanks, AK

PHOTO ADVENTURE



Raymond & Janet Church (G8r.Ray) & (jags1fan)

Anchorage, AK, to Fairbanks, AK



Anchorage, AK, to Fairbanks, AK



(G8r.Ray) & (jags1fan)

Anchorage, AK, to Fairbanks, AK



Raymond & Janet Church (G8r.Ray) & (jags1fan)

Anchorage, AK, to Fairbanks, AK




Leg 11


(G8r.Ray) & (jags1fan)

Anchorage, AK, to Fairbanks, AK











Anchorage, AK, to Fairbanks, AK



Raymond & Janet Church (G8r.Ray) & (jags1fan)



Anchorage, AK, to Fairbanks, AK





Anchorage, AK, to Fairbanks, AK

