Fairbanks, AK, to Chicken, AK

ROADWAY & CONDITIONS – 277.3 miles

AK Route 2 – Alaska Highway & AK Route 5


- Good roadway surface and shoulders until the last 25 miles of AK Route 5
- Highway speeds until the last 25 miles of AK Route 5: 20-25 mph
- Very few scenic turnouts
- Very few small towns along the route

CAMPGROUND

- Chicken Gold Camp
 - Stay: 5 Nights
 - Cost: \$150.00 USD
 - Site: Pull through, Not level
 - Electric Hook Up (EHU): 30A
 - No WiFi

Fairbanks, AK, to Chicken, AK

PHOTO ADVENTURE



Fairbanks, AK, to Chicken, AK



Fairbanks, AK, to Chicken, AK





Fairbanks, AK, to Chicken, AK



Leg 12



Fairbanks, AK, to Chicken, AK




Leg 12

Fairbanks, AK, to Chicken, AK



Fairbanks, AK, to Chicken, AK



Raymond & Janet Church (G8r.Ray) & (jags1fan)

Leg 12

Chicken, AK, to Kluane Lake (Destruction Bay), YT

ROADWAY & CONDITIONS – 277.4 miles

AK Route 5, AK Route 2 – Alaska Highway – Chicken, AK, to Canadian Border

- Fairly good roadway surface and shoulders
- Slightly reduced highway speeds after the first 25 miles of AK Route 5
- No small towns along the route

Border Crossing

- Agents are very courteous
- Cost to transport one shotgun through the country is \$25 CAD; permit is valid for 60 days
- Delay: ~20 minutes for processing shotgun transport permit
- YT Route 1 Alaska Highway Canadian Border to Destruction Bay
 - Frequent Frost Heaves and some construction zones
 - Suggested speed: ~15 mph
 - Very few small towns along the route



Chicken, AK, to Kluane Lake (Destruction Bay), YT

CAMPGROUND

Destruction Bay RV Lodge

Stay: 1 Night

Cost: \$35.00 CAD (~\$32.00 USD)

Site: Pull through, Not level

Full Hook Up (FHU): 50A, Water, No Sewer (Dump site only)

Free WiFi

Chicken, AK, to Kluane Lake (Destruction Bay), YT

PHOTO ADVENTURE



Raymond & Janet Church (G8r.Ray) & (jags1fan)

Leg 13

Chicken, AK, to Kluane Lake (Destruction Bay), YT



Chicken, AK, to Kluane Lake (Destruction Bay), YT



Leg 13

(G8r.Ray) & (jags1fan)

Chicken, AK, to Kluane Lake (Destruction Bay), YT




Raymond & Janet Church (G8r.Ray) & (jags1fan)


Leg 13



Chicken, AK, to Kluane Lake (Destruction Bay), YT



Chicken, AK, to Kluane Lake (Destruction Bay), YT



Kluane Lake (Destruction Bay), YT, to Teslin, YT

ROADWAY & CONDITIONS – 271.6 miles

YT Route 1 – Alaska Highway

- Improving roadway surface and shoulders
- Slightly reduced highway speeds due to frequency of Frost Heaves
- Few small towns and Whitehorse, YT, along the route

CAMPGROUND

- Yukon Motel and Lakeshore RV Park
 - Stay: 1 Night
 - Cost: \$28.35 CAD (~\$26.08 USD)
 - Site: Pull through, Not level
 - Full Hook Up (FHU): 30A, Water, No Sewer (Dump site only)
 - Free WiFi

Kluane Lake (Destruction Bay), YT, to Teslin, YT

PHOTO ADVENTURE




Kluane Lake (Destruction Bay), YT, to Teslin, YT




Raymond & Janet Church (G8r.Ray) & (jags1fan)

Leg 14

Kluane Lake (Destruction Bay), YT, to Teslin, YT



Kluane Lake (Destruction Bay), YT, to Teslin, YT



Raymond & Janet Church (G8r.Ray) & (jags1fan)

Leg 14

Teslin, YT, to Iskut, BC

ROADWAY & CONDITIONS – 343.1 miles

YT Route 1 – Alaska Highway & BC Route 37 – Stuart-Cassiar Highway

- YT Route 1 (Alaska Highway): Improving roadway surface and shoulders to BC Route 37 intersection
- BC Route 37 (Cassiar Highway): Mostly fair to poor roadway surface and very narrow shoulders
- Reduced highway speeds due to frequency of Frost Heaves
 - Few small towns along the route

CAMPGROUND

- Mountain Shadow RV Park
 - Stay: 1 Night
 - Cost: \$36.00 CAD (~\$33.12 USD)
 - Site: Pull through, Not level
 - Full Hook Up (FHU): 30A, Water, Sewer
 - Free WiFi

Teslin, YT, to Iskut, BC

PHOTO ADVENTURE



Teslin, YT, to Iskut, BC



Teslin, YT, to Iskut, BC



Teslin, YT, to Iskut, BC



Teslin, YT, to Iskut, BC



Teslin, YT, to Iskut, BC



Teslin, YT, to Iskut, BC



Teslin, YT, to Iskut, BC



Iskut, BC, to Stuart, BC/Hyder, AK

ROADWAY & CONDITIONS – 193.2 miles

BC Route 37 – Stuart-Cassiar Highway & BC Route 37A – Stuart Highway

- BC Route 37 (Cassiar Highway): Improving roadway surface and narrow shoulders to BC Route 37A intersection
- BC Route 37A (Stuart Highway): Mostly fair to good roadway surface and very narrow shoulders
- Highway speeds
- Few small towns along the route

CAMPGROUND


- Bear River RV Park
 - Stay: 3 Night
 - Cost: \$114.91 CAD (~\$105.72 USD)
 - Site: Pull through, Not level
 - Full Hook Up (FHU): 30A, Water, Sewer
 - Free WiFi

Iskut, BC, to Stuart, BC/Hyder, AK

PHOTO ADVENTURE



Iskut, BC, to Stuart, BC/Hyder, AK



Iskut, BC, to Stuart, BC/Hyder, AK




Leg 16


Iskut, BC, to Stuart, BC/Hyder, AK



Iskut, BC, to Stuart, BC/Hyder, AK



Iskut, BC, to Stuart, BC/Hyder, AK




Raymond & Janet Church (G8r.Ray) & (jags1fan)

Leg 16

Iskut, BC, to Stuart, BC/Hyder, AK



Iskut, BC, to Stuart, BC/Hyder, AK



Stuart, BC/Hyder, AK, to Houston, BC

ROADWAY & CONDITIONS – 245.0 miles

BC Route 37A – Stuart Highway, BC Route 37 – Stuart-Cassiar Highway & CA Route 16 – Yellowhead Highway

- BC Route 37A (Stuart Highway): Mostly fair to good roadway surface and very narrow shoulders
- BC Route 37 (Cassiar Highway): Improving roadway surface and narrow shoulders to BC Route 37A intersection
- CA Route 16 (Yellowhead Highway): Good roadway surface and shoulders
- Highway speeds
- Small towns along the route

Stuart, BC/Hyder, AK, to Houston, BC

CAMPGROUND

Shady Rest RV Park

Stay: 1 Night

Cost: \$31.50 CAD (~\$28.98 USD)


Site: Pull through, Not level

Full Hook Up (FHU): 30A, Water, Sewer


Free WiFi

Stuart, BC/Hyder, AK, to Houston, BC


PHOTO ADVENTURE




Stuart, BC/Hyder, AK, to Houston, BC



Stuart, BC/Hyder, AK, to Houston, BC



Stuart, BC/Hyder, AK, to Houston, BC



Raymond & Janet Church (G8r.Ray) & (jags1fan)

Leg 17

Houston, BC, to Lac La Hache, BC

ROADWAY & CONDITIONS – 380.4 miles

CA Route 16 – Yellowhead Highway & BC Route 97 – Cariboo Highway

- Good roadway surface and shoulders
- Highway speeds
- Small towns along the route

CAMPGROUND

- Shady Rest RV Park
 - Stay: 1 Night
 - Cost: \$29.30 CAD (~\$26.96 USD)
 - Site: Pull through, Not level
 - Full Hook Up (FHU): 50A/30A, Water, Sewer
 - Paid WiFi: \$2.00 CAD/24-hour

Lac La Hache, BC, to Bellingham, WA

ROADWAY & CONDITIONS – 284.4 miles

BC Route 97 – Cariboo Highway, CA 1 – TransCanada Highway, & BC Route 13 to Washington Border Crossing

- Very good roadway surface and shoulders
- Highway speeds
- Small towns along the route
- BC Route 13: Municipal streets and neighborhoods (for heavy truck traffic)

Border Crossing

- Agents are very courteous
- Delay: 90+ minutes due to rush hour traffic
- WA Route 539
 - Primarily 2-lane roadway
 - Good roadway surface
 - Traffic lights and round-abouts (traffic circles)
- CAMPGROUND
 - Bellingham RV Park

Lac La Hache, BC, to Bellingham, WA

PHOTO ADVENTURE



Raymond & Janet Church (G8r.Ray) & (jags1fan)

Leg 19

Lac La Hache, BC, to Bellingham, WA



Lac La Hache, BC, to Bellingham, WA



Lac La Hache, BC, to Bellingham, WA



Lac La Hache, BC, to Bellingham, WA

